

Fish Rules App

Grouper, Red Hind

28° 48.71 -80° 30.29

South Atlantic Federal Waters

Easy

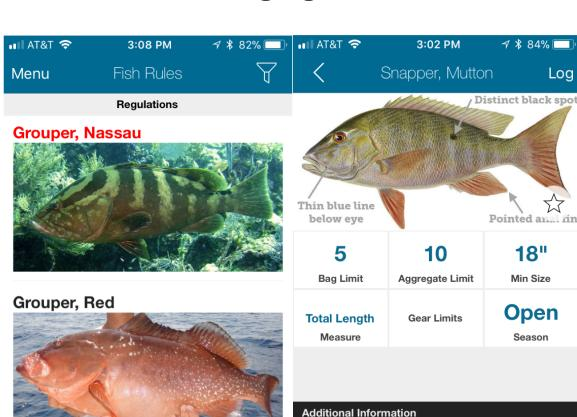
- Phone's GPS used to show relevant regulations (eg, State vs Federal)
- Uses calendar to show if a species is open/closed today.
- Quick and easy to understand
- Photos & clues to help ID species

Up to date

Regulations are continuously updated.

No signal required

It works even when you don't have a signal.



Must be landed with head and fins intact. Effective 2/10/18 the minimum size

increased to 18 inches and the bag limit

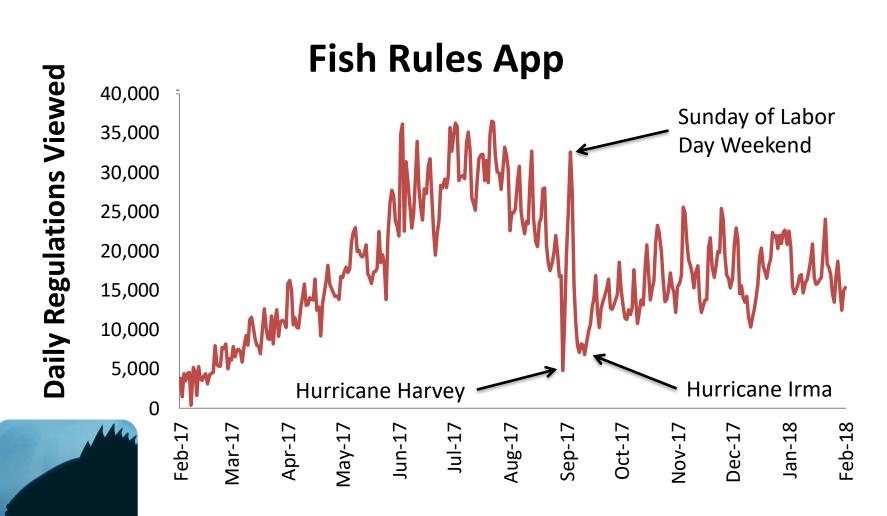
South Atlantic Federal Waters

31° 23.28 -80° 24.72

decreased to 5 mutton snapper per person.

If you are bringing fish back to the U.S. from the

6,466,693 Total Regulations Viewed Period of Record: 2/1/17 – 1/31/18



Top 20 Regulatory Regions Viewed

Rank	Regulatory Region	# of Views	% of Views
1	FL Atlantic State Waters	2,422,490	36%
2	FL Gulf State Waters	1,750,002	26%
3	USA Atlantic	534,534	8%
4	NC State Waters	469,969	7%
5	FL SE Region	180,776	3%
6	FL SW Region	142,437	2%
7	South Atlantic Federal Waters	128,463	2%
8	SC State Waters	126,468	2%
9	Texas State Waters	109,802	2%
10	Alabama State Waters	107,600	2%
11	FL Monroe County	102,129	2%
12	Gulf of Mexico Federal Waters	95,074	1%
13	Louisiana State Waters	66,970	1%
14	FL NW Region	65,896	1%
15	New York State Waters	46,022	1%
16	Mississippi State Waters	38,672	1%
17	Georgia State Waters	38,064	1%
18	Virginia State Waters	35,477	1%
19	Bahamian Waters	35,370	1%
20	New Jersey State Waters	31,628	0%

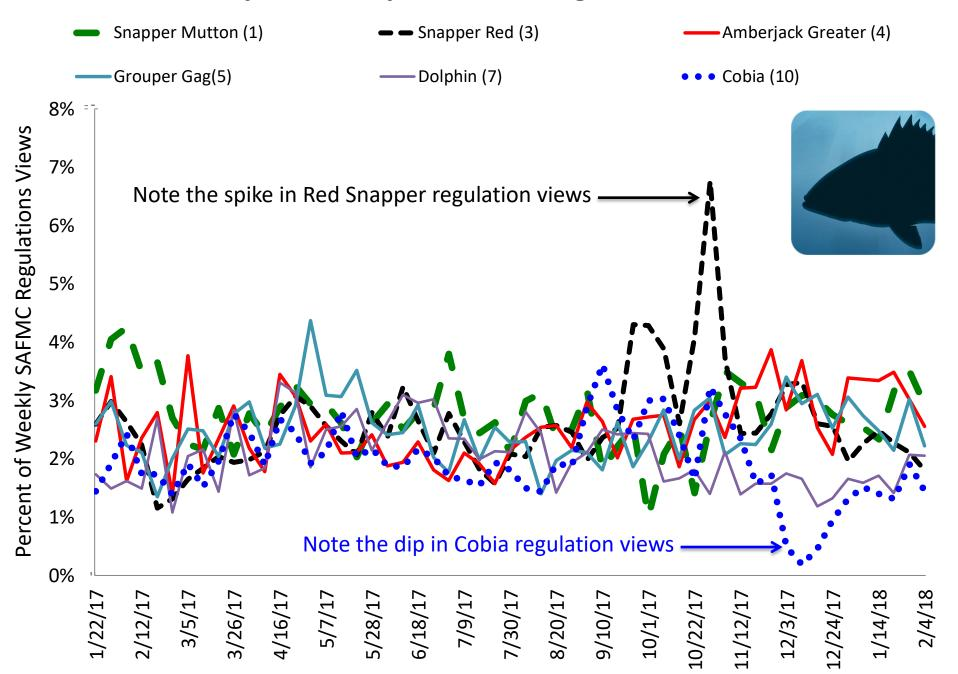
Rank	Species	(% of Total)
1	Snapper, Mutton	3%
2	Grouper, Black	3%
3	Snapper, Red	3%
4	Amberjack, Greater	3%
5	Grouper, Gag	3%
6	Grouper, Red	2%
7	Dolphin	2%
8	Grouper, Snowy	2%
9	Snapper, Gray	2%
10	Cobia	2%
11	Snapper, Vermilion	2%
12	Snapper, Yellowtail	2%
13	Triggerfish, Gray	2%
14	Hogfish	2%
15	Snapper, Lane	2%
16	Sea Bass, Black	1%
17	Amberjack, Lesser	1%
18	Wahoo	1%
19	Barracuda, Great	1%
20	Grouper, Scamp	1%
	Total	39%

Views

Most Common SAFMC Species Viewed

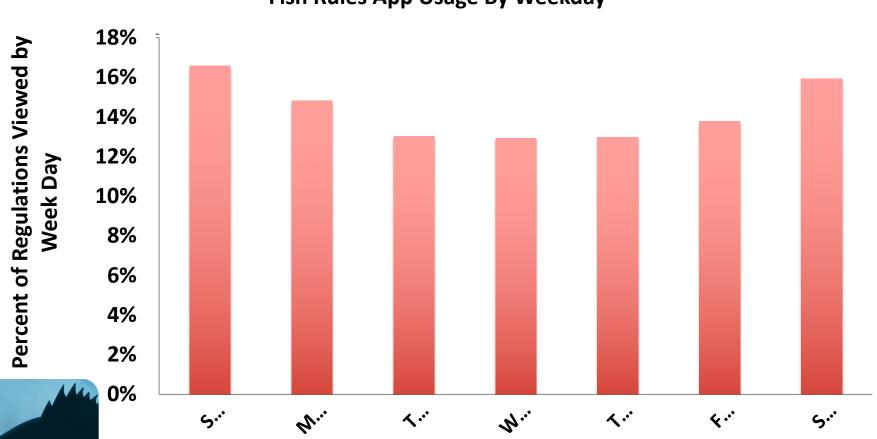
Regulation Views (% of Total)
23%
16%
13%
11%
10%
9%
8%
7%
4%
100%

Weekly Variability in SAFMC Regulations Viewed

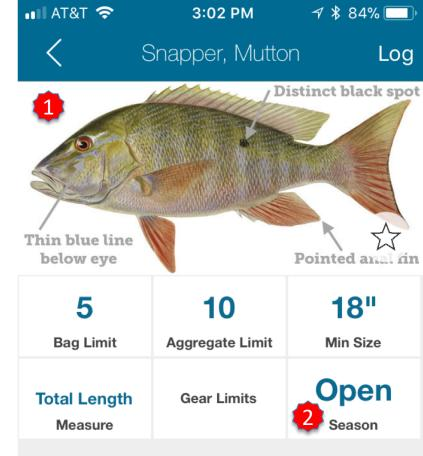


When Do Fish Rules App Users Check Regulations?

Fish Rules App Usage By Weekday



- Swipe picture left or right to see more pictures and species identification clues
- Season status based on today; tap "Open" to see closed season dates
- 3. GPS shows your location and filters regulations appropriate to your actual location. Or, tap this location bar to manually set your location.



Additional Information

Must be landed with head and fins intact.

Effective 2/10/18 the minimum size increased to 18 inches and the bag limit decreased to 5 mutton snapper per person.

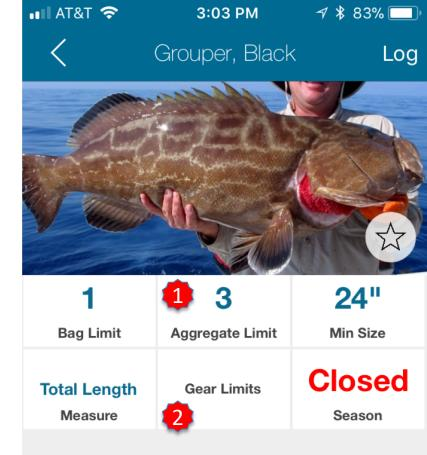
If you are bringing fish back to the U.S. from the







- 1. Tap Aggregate Limit to see a list of all species included in the aggregate, and the bag limit for each species.
- Tap Gear Limits to see relevant regulations
- 3. Clickable links take the user directly to information of interest.



Additional Information

No more than 1 Black or Gag Grouper.

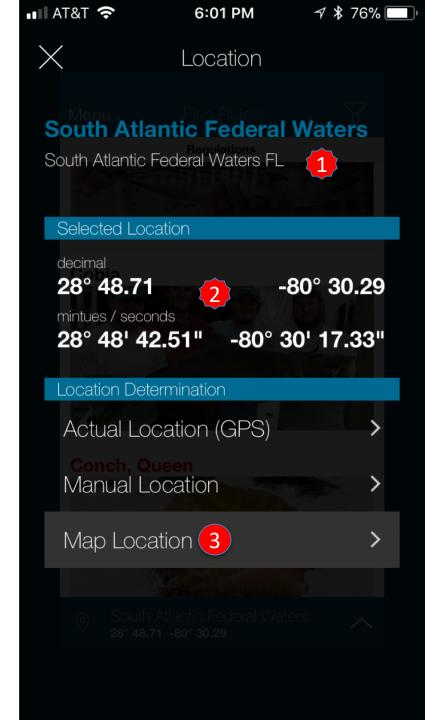
Must be landed with head and fins intact.

If you are bringing fish back to the U.S. from the Bahamas by water, please see Bringing fish back from the Bahamas.



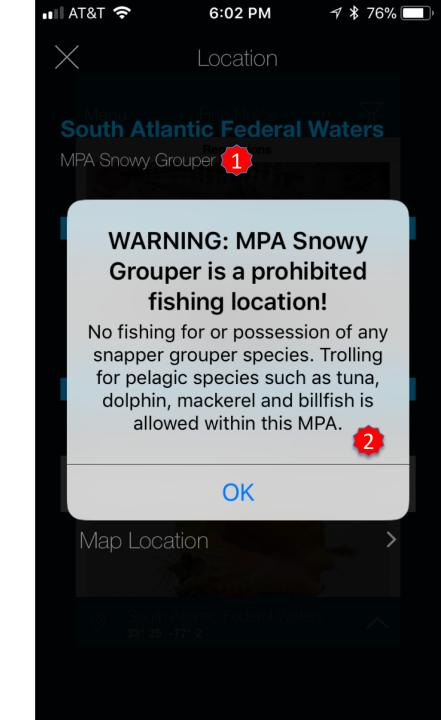


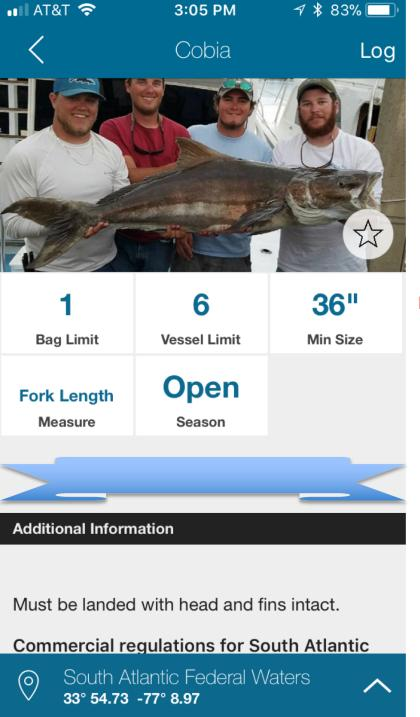
- 1. The Location Page tells you what regulatory regions apply. The app sorts regulations based on these regions.
- 2. The Location Page tells you where you are.
- 3. And, you can manually set your location. If you manually set your location, we recommend using Map Location.



- If you check Fish Rules App while stopped inside a MPA, Fish Rules App will display a warning that informs you of the relevant regs.
- If you manually set your location to a point within a MPA, Fish Rules App will alert you that the location is within a MPA.









Fish Rules
App shows
the right
regulations
based on
your
location.



33"

Min Size

3:05 PM

√ \$ 83% □

Fork Length

Measure

Open

Bag Limit

■■ AT&T 奈

Season

Additional Information

These regulations are for Federal Waters offshore of Florida, i.e., the Florida East Coast Zone. For more information, see SAFMC-cobia.



South Atlantic Federal Waters 28° 48.71 -80° 30.29



Fish Rules App

How can we improve?

- What features do you like most?
- What features need improving?
- What features are missing?

Email us at: cameron.rhodes@safmc.net albrey@fishrulesapp.com

